IREDELL COUNTY

Cities/ Towns: Harmony, Love Valley, Mooresville, Statesville, Troutman, Union Grove

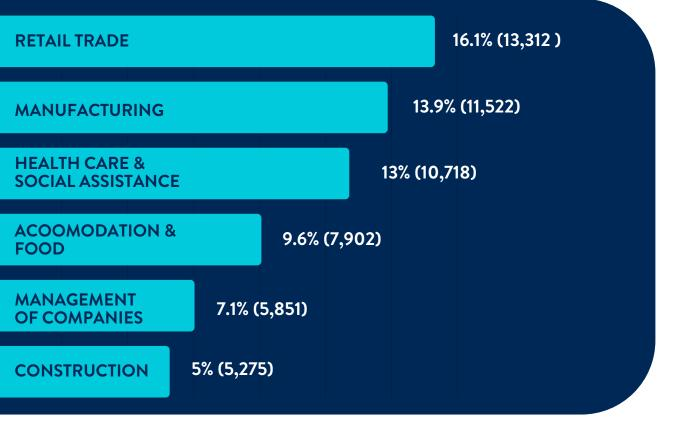
Iredell County is located just 30 miles north of Charlotte. Spanning across 574 square miles, Iredell sits at the foothills of the Appalachian Mountains to the south and has the largest shoreline of Lake Norman to the south. Iredell has established itself as one of the Charlotte Region's population and employment centers with 47 percent of its workforce coming into Iredell from the 9 bordering counties. Iredell is an attractive location to live and work with top ranked public and private education systems, a strong healthcare network, low cost of living, safe communities, and access to a variety of entertainment and outdoor activities.





EST POPULATION 205,173 (2030)
MEDIAN AGE 41
LABOR FORCE 113,788
REGIONAL LABOR FORCE 1,536,696
(CHARLOTTE REGION)

TOP 5 LARGEST SECTORS BY EMPLOYMENT PERCENTAGES



EDUCATIONAL INSTITUTIONS



MAJOR EMPLOYERS









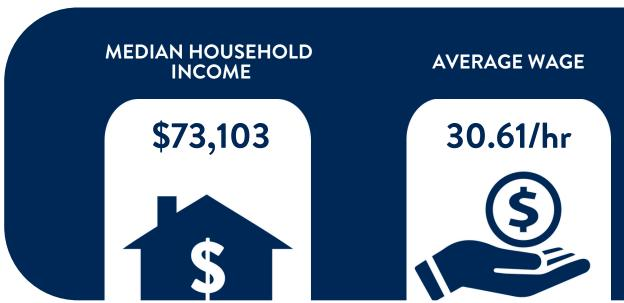








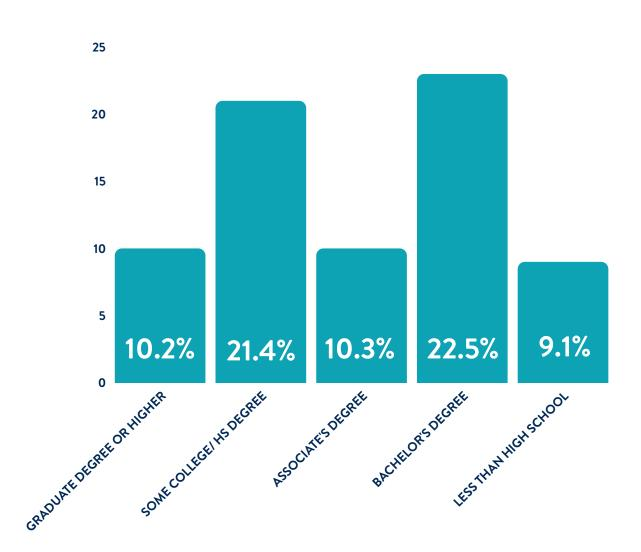
INCOME



<u>ന്</u>

EDUCATION POPULATION AGE 25+

HIGH SCHOOL GRADUATION RATE 91%
POST SECONDARY DEGREE 47%



INDUSTRY CLUSTERS





TRANSPORTATION/ ACCESS



AVERAGE RESIDENT COMMUTE TIME: 23 MINUTES

CLOSEST INTERSTATE HIGHWAY ACCESS: INTERSTATES 77, 40, 85 AND HIGHWAYS 70, 64



WITHIN A 2-DAY TRUCKING TIME OVER 70% OF THE US POPULATION IS ACCESSIBLE AND 35% IS ACCESSIBLE WITHIN 1-DAY OF TRUCKING



PORTS – 3 DEEP-WATER PORTS WITHIN 250 MILES, CHARLOTTE INLAND PORT AND 2 INTERMODAL FACILITIES (CSX AND NORFOLK SOUTHERN)



RAIL - NORFOLK SOUTHERN, AND ALEXANDER RAILROAD



AIRPORT – 40 MINUTES TO CLT INTERNATIONAL AIRPORT –7TH BUSIEST AIRPORT IN THE WORLD LOCAL AIRPORT: STATESVILLE REGIONAL AIRPORT– TOP 10 BUSIEST & PERFORMING AIRPORTS IN NC



Jenn Bosser
President & CEO
Iredell EDC